

The Green River Trails of Central Kentucky

Branding
Maps/Trail Routes
Artwork/Vector Graphics/Illustrations
Photographs
Online/Web/Domain, Social Media, Search Engine Marketing

info@GreenRiverTrails.com

Developed/Sponsored by: Downtown Campbellsville™

THE GREEN RIVER TRAILS™

OF CENTRAL KENTUCKY







Branding - Typography - Concepts







Typography should be reproducible in 1 color, all mediums (print, web, textiles)

Branding - Logo (Concepts)

Concepts

Hat and Sign logo







GR

GRT

GR GRT

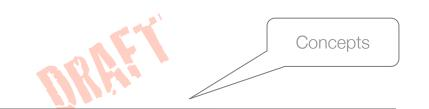
Design Trend: Typography is the logo, Sketches shown in B&W. All branding variations (dimensional) must fit in allowable space/shapes

Sign - Signage on the Trail





Signage / Way Finding





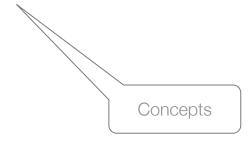






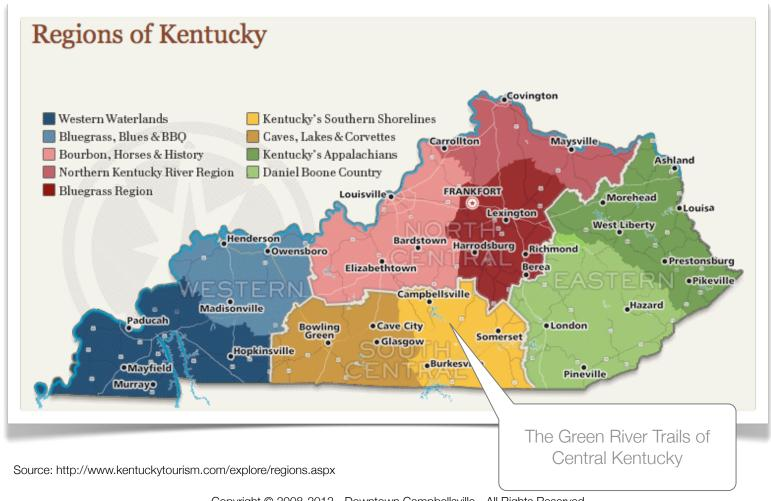
Maps/Trail Routes

- Central Loop Trail (Downtown)
- Campbell Trail (Northeast Spur)
- •Green River Trail (West Trail)
- Emerald Isle Trail (East Trail)



Tourism - Regions of Kentucky

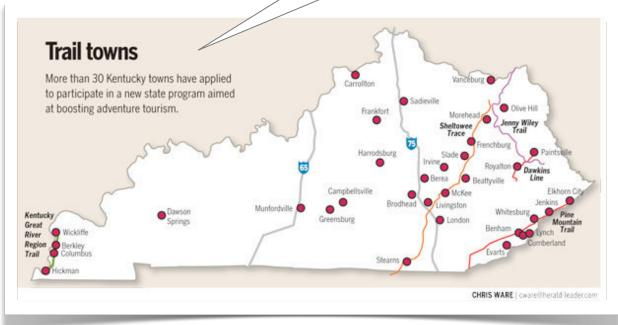
How we fit... Kentucky Tourism defines us as "Southern Shorelines". Our trail town efforts should leverage this marketing message.



The Crowded Marketplace for Trail Towns in KY

1/30th of Kentucky's Trail Town resources are dedicated to Campbellsville / Taylor County

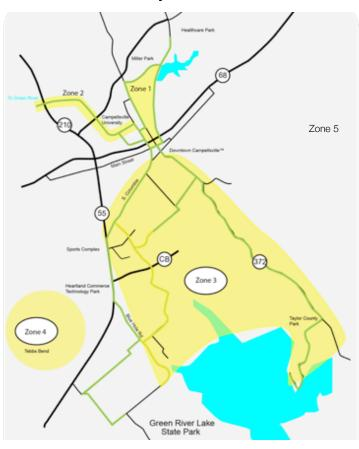
Crowed marketplace with 30 new entries for "trail town" in 2012



Source: http://www.kentucky.com/2012/08/22/2307770/kentucky-towns-looking-to-boost.html

Zones - Loops, Spurs

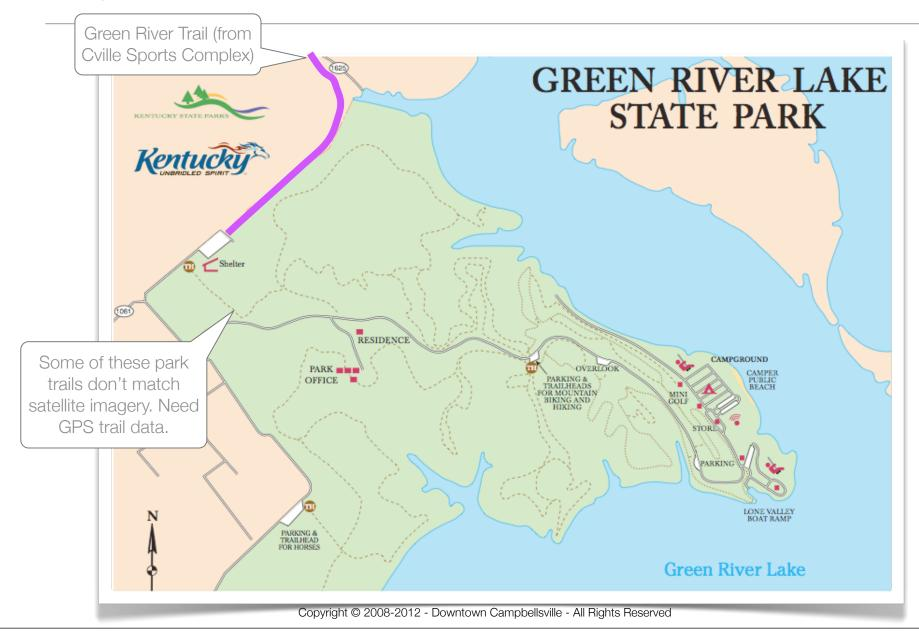
Methodology for Managing Project Scope, Priorities, Cost, and Milestones



Priority/Zones

- Zone 1 Central Loop, City Center
- Zone 2 NE Spurs to Zone 1 Heistand House, and/or others
- Zone 3 South extension to Green River Lake / Blue Hole Road
- Zone 4 Extension to Tebbs Bend and fringe of Taylor County
- Zone 5 Beyond Taylor County

Map - Green River Lake State Park



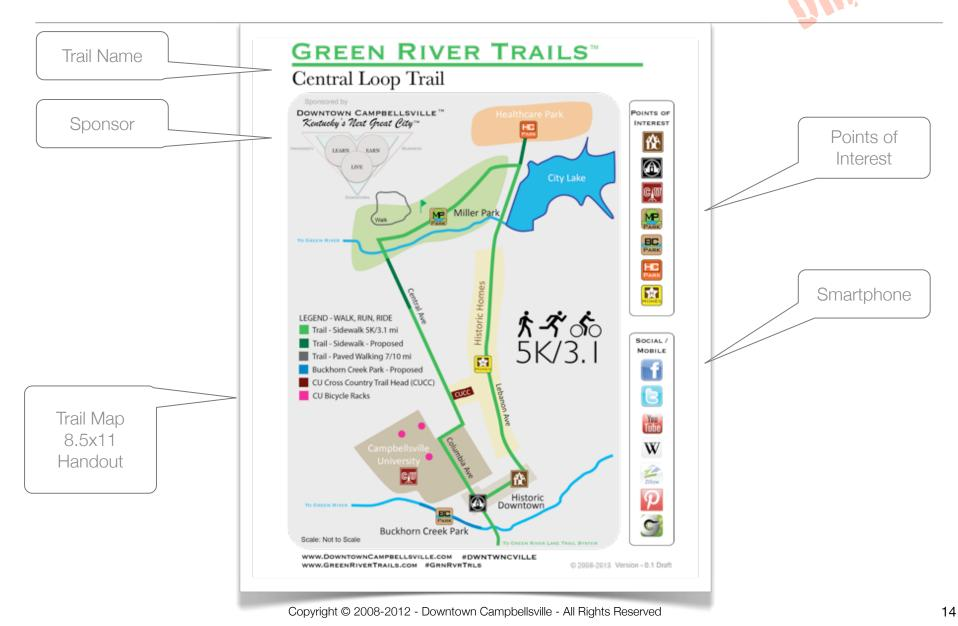
Maps - Campbellsville Sports Complex



Source:http://www.cknj.com/content/plans-being-made-new-sports-complex

Copyright © 2008-2012 - Downtown Campbellsville - All Rights Reserved

Map/Handout - Central Loop Trail



Map - App (Phone/Tablet)

Promote: Campbellsville has 3G/4G Cell Coverage



Links to:

Points of Interest, Audio / GPS Tours

Links to:

Social Media, Videos, Daily Deals

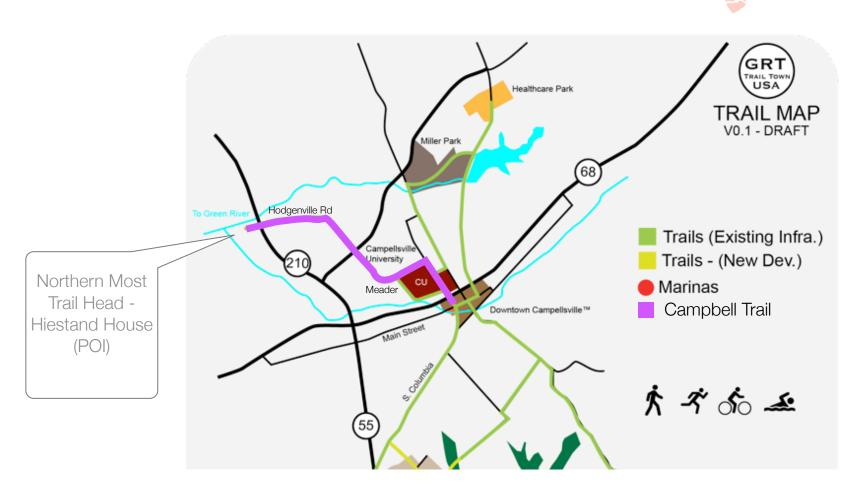
Map - Central Loop Trail



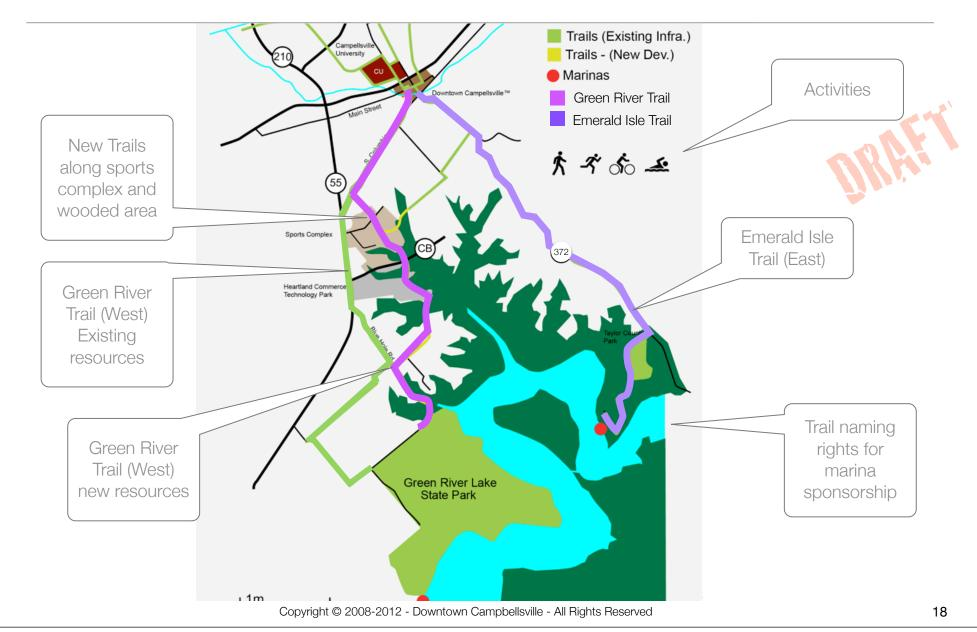


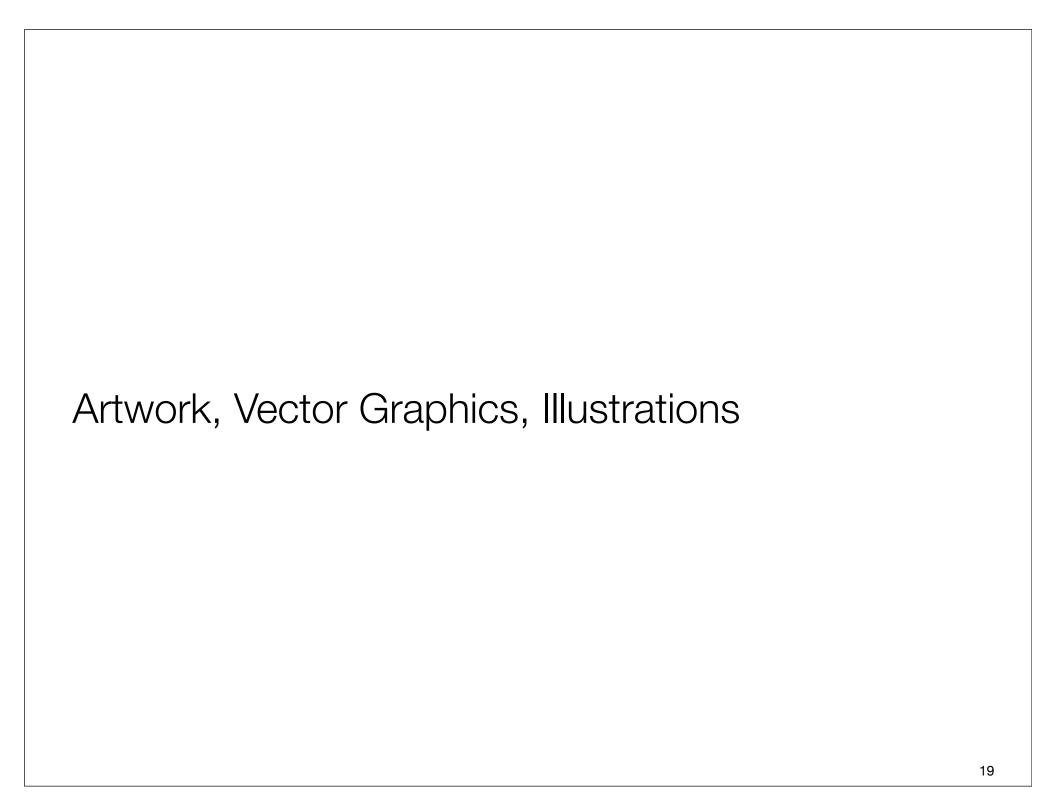
Map - Campbell Trail (Northeast Spur)





Map - Green River Trail (West), Emerald Isle Trail (East)





Artwork - Points of Interest

TRH, Dentists, etc







Add Yours Here











Faculty, Alumni, Students









Audio Tours, Video Tours, Tweets, GPS Tours

Artwork - Activities, Accessibility Icons





Maps - Buckhorn Creek Park - Reclamation Project - New Park & Trail near Central Loop


May 2012





Existing Assets - Seldom Seen

CU Bike Racks - Village/Residences 3+ locations



CU Cross Country Trail Head - Central Avenue

Sponsorship - Sports Marketing











Online - Domain



The Green River Trails of Central Kentucky www.GreenRiverTrails.com Green River Trails

Distinguishes
the Green River region as a
significant tourism destination
(similar importance to the
keyword "Cumberland")

Too small and local in scope

Campbellsville / Taylor County

Social Media

The Green River Trails of Central Kentucky

QR Codes



www.Facebook.com/GreenRiverTrails





#GrnRvrTrls

To Do: Instagram, Pinterest, etc.

Search Engine Marketing & Analytics

Meta = Title

The Green River Trails of Central Kentucky

Meta = Description

The Green River Trails of Central Kentucky

Meta = Keywords

green river, trails, tourism, kentucky, cycling, boating, vacation...

H1 Tags

The Green River Trails of Central Kentucky

Contact Us

www.GreenRiverTrails.com info@greenrivertrails.com #GrnRvrTrls

Volunteer/Author will.patton@downtowncampbellsville.com